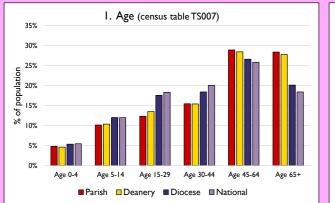
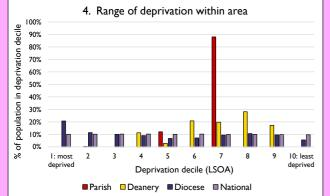
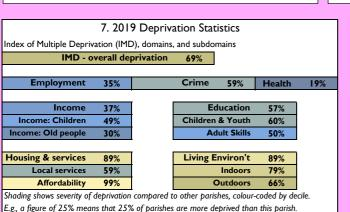
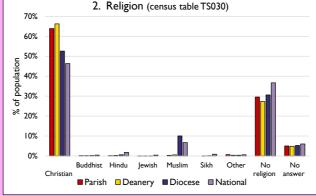
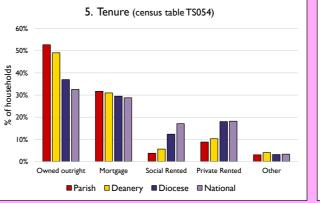
## National Census 2021 Dashboard for the Parish of Stalmine St James in the deanery of GARSTANG











	Parish	Deanery	Diocese	National
Population	1,912	43,646	1,384,414	56,506,784
Occupied households	848	18,874	587,351	23,444,438
Living in households	1,907	42,970	1,355,800	55,542,946
Average household size	2.25	2.28	2.31	2.37
Living in communal estab'ts	5	676	28,614	963,838

## Parish, Deanery and Diocese codes

Parish	530227	Stalmine St James
Deanery	53203	GARSTANG
Diocese	3	Blackburn

## Notes & definitions

Census and deprivation statistics have been mapped onto parish boundaries, and are therefore approximations.

Census data as shown in figures 1-3,5, & 6 are derived from the National Census 2021 produced by the Office of National Statistics (ONS). For details from ONS see: https://www.nomisweb.co.uk/sources/census\_2021 .

Deprivation statistics are derived from the English Indices of Deprivation 2019, produced by the Ministry of Housing, Communities & Local Government. More details can be found at: https://www.gov.uk/government/statistics/english-indices-of-deprivation-2019.

Deprivation statistics are published at LSOA level. Figure 4 shows how the population of each area is split across LSOAs, categorised by LSOA deprivation decile. For more detailed parish census and deprivation information, see: https://www.churchofengland.org/about/data-services/resources-publications-and-data#na . For an interactive map showing parish deprivation and census statistics, see: http://arcg.is/IRaS4CS.

100% 90%

80%

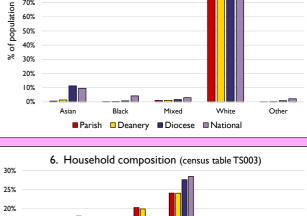
70%

Parish deprivation statistics in figure 7 are colour-coded by parish deprivation decile:

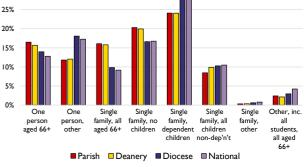
<most deprived<="" th=""><th colspan="4"> Medium</th><th colspan="3"> Least deprived&gt;</th></most>			Medium				Least deprived>			
Coding	5%	15%	25%	35%	45%	55%	65%	75%	85%	95%

Produced by the Data Services Team, Church House, Great Smith Street, London SWIP 3AZ. Date of production: 27/2/2024. Version 32; index: 10831

Every effort has been made to ensure that data are reliable. We would be grateful to be notified of errors and to receive comments/suggestions: please email statistics.unit@churchofengland.org



3. Ethnic group (census table TS021)



THE CHURCH OF ENGLAND